Municipal Setting Designations A Guide for Cities

GI-326

August 2007

INTRODUCTION

The 78th Texas Legislature passed a Municipal Setting Designations (MSDs) statute, effective September 1, 2003, governing the potability of groundwater and the requirements for removing contaminants from groundwater. The law authorized the TCEQ to receive, process, and certify MSD applications for properties with contaminated groundwater that are located in cities or their extraterritorial jurisdiction. The TCEQ can certify an application only if there is local city support. The city has the choice to either support or not support an MSD application. Because of this need for city support, city officials can expect to be contacted by persons who wish to pursue state certification of an MSD. Cities can also pursue MSDs for their own use.

The MSD law creates a new alternative to persons addressing the groundwater contamination they are responsible for causing, as well as to persons who "volunteer" to address groundwater contamination. The MSD statute limits investigation and remediation requirements for contaminated groundwater on MSD properties when that groundwater is not used and will not be used in the future for potable water.

This document is provided as a reference about MSDs for city governments and explains:

- what an MSD is,
- the purpose behind the law, and
- potential considerations when the city is deciding its position on MSD certification.

Further information on MSDs can be accessed online at <www.tceq.state.tx.us/goto/msd>. You may contact the TCEQ Remediation Division directly at 512-239-2200. Ask to speak with a staff member knowledgeable about MSDs.

MSD OVERVIEW

An MSD is an official state designation given to property within a municipality or its extraterritorial jurisdiction that certifies that designated groundwater at the property is not used as potable water, and is prohibited from future use as potable water because that groundwater is contaminated in excess of the applicable potablewater protective concentration level. The prohibition must be in the form of a city ordinance, or a restrictive covenant that is enforceable by the city and filed in the property records. The MSD property can be a single property, multiple properties, or a portion of a property.

Definitions:

Groundwater—The water present below ground surface.

Potable Water—The statute defines potable water as water that is used for drinking, showering, bathing, cooking, or for irrigating crops intended for human consumption.

Potable-Water Protective Concentration

Level —A maximum concentration of a contaminant in groundwater that is noninjurious to people using the groundwater for potable purposes. Potable-water protective concentration levels are specific to each contaminant and are reported in units of milligrams of contaminant per liter (mg/L) of water.

BACKGROUND AND PURPOSE

The purpose of the MSD law is to provide a less expensive and faster alternative to the existing state environmental regulations governing the investigation and cleanup of contaminated groundwater. The statute substitutes a municipal ordinance or restrictive covenant for TCEQ regulations to protect the public against exposure to contaminated groundwater.

In many cities, some of the chemicals spilled onto the ground by commercial or industrial activities have seeped through the soil and into groundwater. Because groundwater is frequently a source of potable water for people, the state regulations typically require the investigation and remediation of the contaminated groundwater to support potable water use. In almost every case, potable water use of groundwater is the strictest standard the state uses to regulate the cleanup of contaminated groundwater.

In some city locations, however, no one is using groundwater as potable water in the vicinity of the contaminated groundwater zone, and there is no plan to use that groundwater as potable water in the future because another source of water is available. For such instances, the MSD statute provides an alternative that overrides standard TCEQ regulatory requirements. Instead of restoring or controlling the contaminated zone so it's groundwater can be used as potable water, a prohibition is placed on the designated groundwater beneath the MSD property to prevent its use as potable water.

However, if there is a potable-use water well within one-half mile of the MSD property boundary, then the extent of any groundwater contamination beyond that boundary does have to be determined and the water remediated in accordance with the statute. If there is no such well, then the contamination will not be assessed or remediated for potable purposes, but assessment could be required for other purposes.

Because people or animals, fish, and plants (ecological receptors) may be exposed to the contamination in other ways, the law still allows the TCEQ to require the contamination to be investigated and remediated for other concerns unrelated to potable-water use. For example, the inhalation of vapors originating from the groundwater contaminants or the discharge of groundwater contaminants to lakes or streams can be a concern.

By offering this alternative to address the problem of contaminated groundwater that will not be used as potable water, persons may be more inclined to develop and redevelop properties in municipal areas that have contaminated groundwater.

AUTHORITY TO ESTABLISH AN MSD

The 78th Texas Legislature passed HB 3152, and subsequently that legislation was codified in the Texas Solid Waste Disposal Act (Texas Health and Safety Code 361.801–08). The legislation provided new authority for cities to support MSDs (see Local Government Code 211.003[a], 212.003[a], and 401.005). The THSC was subsequently modified by HB 2018, 80th Legislature. The statutes can be downloaded from <www.tceq.state.tx.us/goto/msd>.

ELIGIBILITY CRITERIA

The statute specifies two eligibility requirements:

- The proposed MSD property must be within the corporate limits or extraterritorial jurisdiction of a municipality authorized by statute.
- There must be a public water supply system that meets state requirements that "supplies or is capable of supplying drinking water" to the MSD property and all properties within one-half mile of the MSD property.

ALLOWABLE APPLICANTS

Any of the following "persons" (as defined in THSC 361.003[23]) can apply for an MSD:

- an individual
- a corporation
- an organization
- a government (including a local government) or governmental subdivision or agency
- a business trust, partnership, association, or any other legal entity

This means that cities can also apply for an MSD. An MSD can be used to address groundwater contamination the applicant is responsible for, or for any other property where there is groundwater contamination, provided the eligibility criteria are met.

STATUTORY NOTIFICATION REQUIREMENTS

The MSD statute requires the applicant to provide a letter to notify the parties identified below that an MSD application is to be submitted to the TCEQ. The notice must be completed in advance of, or at the same time as, an application is submitted to the TCEQ. Specifically, the notice letter must be sent to:

- Each municipality:
 - in which the MSD property is located.
 - with a boundary located within onehalf mile from the MSD property boundary, or
 - that owns or operates a water supply well located within 5 mi from the MSD property boundary;
- Each owner of a "private water well registered with the commission" that is located within 5 mi from the MSD property boundary; and
- Each retail public utility² that owns or operates a groundwater supply well located within 5 mi of the MSD property boundary.

In the notice letter, the applicant is required to:

- identify the location of the proposed MSD property,
- state the reason for the MSD certification,
- state that municipalities and retail public utilities can make comments to the TCEQ.
- identify the type of groundwater contaminants, and
- name the party responsible for the contamination.

Notified parties have up to 60 days after they receive the notice letter to file comments with the TCEQ, if they choose to do so. The TCEQ cannot take action to deny or certify the application until 60 days after the notified parties receive those notices.

THE CITY ROLE

The city is not required by statute to accept, process, or support MSD applications. However, for an MSD to be certified by the TCEQ, municipal support for the application is paramount. Therefore, MSD certification is significantly controlled by the city. For the city where the proposed MSD property is located, the statute allows an MSD application to be certified only if that city council adopts either:

- an ordinance to prohibit potable use of the designated groundwater from beneath the MSD property and to appropriately restrict other uses of, and contact with, the designated groundwater, or
- a resolution that supports the filing of a restrictive covenant by the applicant that is enforceable by the municipality to prohibit potable use of designated groundwater from beneath the MSD property and to appropriately restrict other uses of, and contact with, the designated groundwater.

The statute also defines a role for cities that border the proposed MSD city within one-half mile of the proposed MSD boundary or that own or operate a groundwater supply well located within 5 mi of the proposed MSD boundary. In these cases, the applicant must also provide a notice to that city of the applicant's intent to file an MSD application with the TCEQ. Further, the statute allows the TCEQ to certify an application in such situations only if the city council of that bordering city also adopts a resolution in support of the MSD application.

As stated earlier, no municipality is under statutory obligation to support an MSD application, but without municipal support, the TCEQ is statutorily required to deny the application because it is incomplete. An application is not complete until the ordinance or resolution and restrictive covenant, as applicable, are adopted by the city where the proposed MSD is located, and by any other cities, when applicable. However, in accordance with the statute, the ordinance, resolution, and restrictive covenant can be adopted after the TCEQ processes and "precertifies" the application.

¹ Statutory language that means the TCEQ, but also must include the Texas Water Development Board and the Texas Department of Licensing and Regulation.

² Retail public utility as defined by Texas Water Code 13.002.

In all cases, the TCEQ will need assurance that applicants have the firm support of each required city before submitting an application to the TCEQ. Therefore, it is up to the city to decide what is in its best interest regarding each MSD property that is proposed to be located within its border or within a bordering city. The statute does not prohibit a city from imposing additional application procedures and requirements on the applicant.

Outside of supporting the application, the municipality also needs to confirm the status of public water availability for the TCEQ when the city owns or operates a public drinking water supply system that serves the MSD area. Specifically, the TCEQ must have verification that a public drinking water supply system exists that "supplies or is capable of supplying drinking water" to the MSD property and all surrounding properties within one-half mile of it. The applicant must include this information in the application, but the TCEQ also prefers to directly verify this with the public drinking water supplier. A letter signed by an appropriate city official verifying the availability, or the extent of public drinking water service supplied to the proposed MSD area, is sufficient.

If a city does not support an MSD, it should directly inform the applicant of this fact. Additionally, it can also document this conclusion in a letter submitted to the TCEQ.

THE ROLE OF RETAIL PUBLIC UTILITIES

By statute, retail public utilities (RPUs) have a role in certain instances. The applicant is required to identify every RPU, if any, that owns or operates a groundwater supply well located within 5 mi of the MSD property and provide notice to each identified RPU of the applicant's intent to submit an MSD application to the TCEQ.

If there is any such RPU in the MSD area then, in order for the MSD application to be certified, the applicant must provide a copy of a resolution in support of the MSD application from the governing body of each applicable RPU.

As is the case for a municipality, the RPU is under no statutory obligation to support an MSD application. The TCEQ is also directing

applicants to obtain firm support of each RPU before submitting an application to the TCEQ.

An RPU is also asked to support the TCEQ in processing the application by confirming to what extent its system supplies, or is capable of supplying, water to the MSD property and all properties within one-half mile of it. This information is needed for the application. A letter from each RPU signed by an appropriate official with the RPU verifying the extent of its public drinking water service to the proposed MSD area is sufficient.

City and Retail Public Utility Support

The applicant is not to submit an MSD application to the TCEQ without "firm" municipal and RPU support for the application. Firm support can be demonstrated by providing the TCEQ with a direct indication from an individual within the municipality or RPU who has authority to advise the city council or governing body that they will recommend that the required resolutions or ordinance be adopted.

THE TCEQ ROLE

As with cities and RPUs, the TCEQ's role is established by statute. The TCEQ is to receive and process applications, verify that proposed MSD properties meet statutory eligibility requirements, and verify that applications are administratively complete. If the MSD property is statutorily eligible and the application is complete, then the TCEQ will certify the application.

The TCEQ has statutory authority to deny an application when:

- the eligibility requirements are not met,
- the application is incomplete or inaccurate. or
- based on comments or information from applicant-notified parties or other information, the TCEQ determines the MSD would negatively impact the current and future regional water resource needs or obligations of a municipality, an RPU, or a private well owner.

If the application is certified, the TCEQ is required to provide a copy of the certification to parties who received notice from the applicant,

as well as to all parties who provided comment during the 60-day comment period on the application and to anyone else who requested a copy. The TCEQ will also be available to help municipalities obtain an understanding of the MSD statute and program.

The TCEQ's responsibilities subsequent to MSD certification are determined under the statute in 361.808 (Investigation and Response Action Requirements).

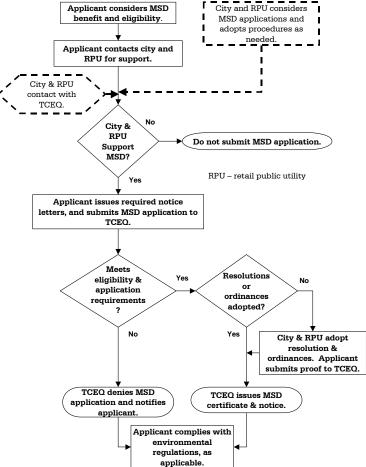


Figure 1. MSD application process. (Dashed lines denote optional actions.)

CERTIFICATION PROCESS

In general, an applicant must give notice to parties identified by statute that an MSD application will be submitted to the TCEQ, and subsequently submit an MSD application for TCEQ consideration. However, as indicated in Figure 1, the process also involves city and RPU support. Note that there are actions required for the applicant, notified cities, RPUs, and the TCEQ. The TCEQ must certify, deny,

or request additional information within 90 days of receiving the application.

If the city anticipates local interest in applying for MSDs, and if the city is, in general, willing to support MSDs, then the city may choose to establish procedures for an applicant to follow when seeking city support as indicated in Figure 1. For example, the City of Fort Worth has adopted procedural ordinances for MSD applicants to follow.

CONSIDERATIONS IN SUPPORTING MSDs

The practical outcome of an MSD is that the requirement to investigate and remediate existing contaminated groundwater for use as potable water will be lessened or eliminated. Instead of the TCEQ regulations, the public is protected through the MSD prohibition on potable-water use.

The following considerations are presented to aid cities unfamiliar with MSDs that are unsure of certain factors they may need to consider.

Water Resource Considerations

Current and future dependence on groundwater for potable water

Consider the source of your current or future potable-water supply and whether existing contaminated groundwater in the MSD area threatens a potable groundwater supply the city or its citizens rely on, or will rely on in the future. The establishment of an MSD is tantamount to authorization to remove that contaminated groundwater zone within the MSD boundary from use for potable water, indefinitely. Figures 2 and 3 illustrate the location of the major and minor groundwater aquifers in the state. Many areas of the state rely on these aquifers for potable water.

In considering whether to support MSDs, in general, if the city relies on surface water or groundwater located far from the MSD area for potable water, then the existing groundwater contamination within the city might not be a particularly important consideration. However, if the city or its citizens rely on groundwater

beneath the city, then the groundwater contamination may threaten the potable-water supply.

When evaluating if there is any such threat to the potable-groundwater supply, relevant factors to consider may include the following, as well as other potential factors:

- what groundwater zone(s) are used
- what groundwater zones are contaminated
- what the degree and extent of the groundwater contamination is
- the hydraulic connection between the potable-groundwater supply and the contaminated groundwater
- how much is known of the location of existing local water wells
- proximity of existing and planned potable-water wells to groundwater contamination
- the design of those potable-water wells and the integrity of those wells against contamination
- potential for future water-well installations outside the MSD potable water-use prohibition

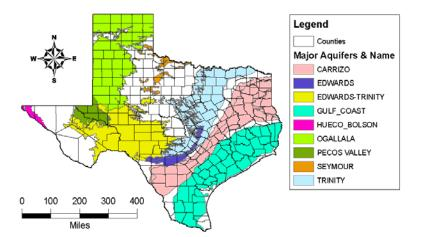
 the chemical and physical properties of the groundwater contaminants

Considering these factors, it may become apparent that MSDs can be appropriately sited anywhere within the city, or only within certain areas of the city, if at all. There may be ways to shore up any uncertainties in the appropriateness of MSDs by placing particular information or action requirements on the applicants.

Irrigation and industrial water sources

If the groundwater is used for non-potable water in the vicinity of the MSD property, the TCEQ is not prohibited by statute from requiring the person to investigate and remediate the groundwater to address those non-potable considerations. Examples of non-potable groundwater use include irrigation of lawns, watering pets and livestock, and industrial process or cooling water. Historically, the TCEQ has typically applied its protective concentration levels for potable-water use to such non-potable uses of groundwater.

Outcrops of Major Aquifers in Texas



Additionally, pumping of groundwater for non-potable use can spread the existing groundwater contamination. The frequency of nonpotable groundwater use in the area might give an indication of whether the municipality might prefer the MSD to cover the full extent of groundwater contamination, or to provide the necessary insight into the appropriate scope and scale of an ordinance prohibiting municipal groundwater use or a restrictive covenant.

Figure 2. Outcrops of major aquifers.

 the local (and possibly regional) hydrogeology (aquifer recharge, groundwater flow, aquifer interconnectivity, etc.)

MSD Management Considerations

MSDs frequently bring up questions regarding management, some of which might not be unique to, or a true consequence of, an MSD.

The City Goals

Depending on the city' goals, MSDs might be an important alternative to removing contaminants from all groundwater. Any restrictive covenant or ordinance used to prohibit potable-water use must at least cover the entire MSD property.

Additionally, the city may want to place such limits outside the MSD boundary as a safeguard against future potable-water use in the MSD area, or in anticipation of other MSDs.

If the city supports use of MSDs and is also contemplating, or is already undertaking, a significant brownfield redevelopment or revitalization project for a city sector, then the scale of MSDs is important. A multi-property or

and resolutions from, different parties within certain radial distances from the boundary of the MSD property. Moreover, the regulatory flexibility a certified MSD provides is tied to whether there are potable-water wells located within one-half mile of the MSD boundary. As the size of the proposed MSD property is increased, the radial distances commensurately

land within the physical limits of that ordinance.

contamination are discovered. The ordinance

does need to stipulate that the reason for the

Be aware that the statute requires notices to,

potable water use prohibition is that the

groundwater is contaminated.

This would allow applications to be filed as additional properties with groundwater

reach farther out and can shift requirements for notification and MSD support as well as allowable relative proximity to potable-water wells, depending on what falls within those radial distances.

Outcrops of Minor Aquifers in Texas

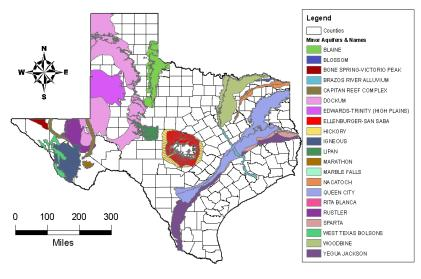


Figure 3. Outcrops of minor aquifers.

regional MSD or a regional ordinance that prohibits the use of the designated groundwater as potable water might be advantageous. An MSD applies to all contamination in the designated groundwater within the MSD boundary, even if it extends across multiple real-estate tracts that have their different sources of contamination within the MSD property.

A regional groundwater ordinance could support subsequent MSD applications filed property by property for the different tracts of

Repeal of Ordinance

The MSD certificate is predicated on the institutional control (ordinance or restrictive covenant) remaining in effect. Therefore, if the city changed its support for an MSD by withdrawing an ordinance, there would be no prohibition against the use of the contaminated groundwater within the MSD for potable water. Accordingly, the TCEQ and the city need to be in communication if there is to be a change in the MSD support at the city. As a courtesy, the TCEQ requests to be notified by the city at least 60 days in

advance of making any such change.

Coverage of the potable-water use prohibition and potable-water well installation

The MSD statute requires only that the designated groundwater **within** the MSD boundary be prohibited from potable use. The MSD prohibition **is not required** to extend beyond the boundary of the MSD or to cover the extent of contaminated groundwater that

may extend beyond the MSD boundary, currently or in the future. There may be no other natural or legal controls or safeguards outside the boundary of the MSD that prevents installation of a potable-water well within one-half mile of the MSD property, subsequent to MSD certification.

If the TCEQ becomes aware of such a situation, then the person responsible for the MSD groundwater contamination will have to assess and remediate for potable purposes in accordance with 361.808 of the MSD statute. Unfortunately, the TCEQ may not be made aware of new wells in the vicinity of the MSD.

If future potable use of groundwater in the vicinity of the MSD property is a concern, then local initiatives to monitor and report water-well installation in the vicinity of existing MSDs may have merit. Some cities may already have other ordinances or controls that prohibit water wells or require a city permit to be obtained before a water well can be installed. Such controls are not typically sufficient to satisfy the MSD ordinance requirements, but can effectively give added protection.

Alternatively, the city may also consider notifying local citizens as a means to safeguard against future potable-water use in the MSD area.

Technical expertise and technical information

When evaluating the appropriateness of MSDs, a city may encounter some complex legal and technical matters. Considerations include which departments should evaluate MSD proposals; what problems, if any, they anticipate in arriving at a conclusion; and what information is needed to support a good decision on the matter. The MSD statute requires the applicant to supply the specific information listed in the statute, but the city might have a need for other information. In that case, it might consider defining procedures for MSD applicants.

Contaminant Considerations

The appropriateness of a particular MSD can depend on the nature of the contaminants and the expected behavior of the groundwater

contaminants over time. Detailed information on contaminant behavior is not required at the time of submitting an MSD application. Therefore, the MSD application may be prepared and submitted to the TCEQ at the front end of a remediation project. This may result in the TCEQ having little to no technical information regarding contaminant conditions at the property at the time of processing the application.

Further, once an application is certified by the TCEQ, the requirements of THSC 361.808 take effect. As discussed previously, depending on the presence or absence of local potable-water wells and the applicability of other exposure concerns in the MSD property and surrounding area, there may not be a requirement to define the nature and extent of groundwater contamination, or to evaluate the potential for the contamination to spread further (laterally, or to deeper groundwater zones).

Also, the groundwater contamination at an MSD property may have a potentially short or long legacy, depending on the nature of the contaminant and site conditions. Some groundwater contaminants, such as benzene, are less persistent in the environment than others. That means that once the contaminant source is mitigated, the dissolved groundwater contaminant commonly degrades or its concentration naturally diminishes due to bacterial, chemical, and/or physical processes.

Other contaminants, such as some chlorinated solvents, are not as readily amenable to natural degradation and may be more persistent in the environment. Additionally, some contaminants degrade to a more toxic groundwater contaminant. For example, tetrachloroethylene, also known as perchloroethylene or "perc"—a commonly used dry-cleaning chemical— degrades through several intermediate chemicals to the more toxic chemical, vinyl chloride.

All other factors being equal, the longer-legacy contaminants might naturally warrant more concern than short-legacy contaminants. Unfortunately, in many instances the longer-legacy contaminants are also among the most difficult, and therefore among the most expensive, to clean up.

Public-Awareness Considerations

For statutory notice requirements, see the Statutory Notification Requirements section of this document on page 3. A city should consider whether it prefers that additional parties, such as landowners or other potential stakeholders, be notified of the proposed MSD.

AN EXAMPLE

Figure 4 illustrates an example MSD. The figure is of a three-dimensional cross-section of a slice into the ground beneath property in a city. In the cross-section, three different groundwater zones are depicted. The box labeled "MSD Property" depicts the lateral and vertical boundaries of the MSD.

In this example, only Groundwater Zone 1 is contaminated. An MSD can only be applied to existing contaminated groundwater zones, not to clean or uncontaminated groundwater zones. Therefore, as indicated by the vertical boundary of the box, only Groundwater Zone 1 is included in the MSD. The portion of Groundwater Zone 1 within the MSD boundary is deemed the "designated groundwater" for the MSD and as such is **prohibited** from current and future use as potable water.

Groundwater Zones 2 and 3 are not contaminated, and therefore they are not eligible for inclusion in the MSD. In this example, only Groundwater Zone 1 is prohibited as a potable water supply. Unless there is a potable-water well within one-half mile of that MSD boundary, the groundwater contamination will not be investigated or remediated for potable-water use.

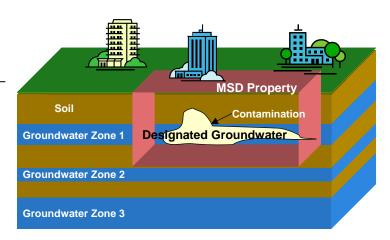


Figure 4. Three-dimensional cross-section of an MSD property and the designated groundwater zone.